
Los Angeles to Mammoth Lakes Tour





Tours4Mobile

The Home of Visual Travel Tours
Like a friend showing you around!

Table of Contents

Tour Summary
Introduction
Tips
Chapter 1 - Los Angles to Mojave
Chapter 2 - Mojave to Lone Pine
Chapter 3 - Lone Pine to Bishop
Chapter 4 - Bishop to Mammoth Lakes
Maps
Author Biography
Publisher

Tour Summary


The drive from Los Angeles to Mammoth Lakes is full of beauty and history. As you drive past the towering Sierras, you will pass historic sites made famous by California bandits. You will be following the route of gold prospectors and of Mulholland's controversial aqueduct. The land is full of volcanoes, ancient waterfalls, earthquake faults, and vast valleys, each with a unique tale of geologic upheaval. Many of these locations will look familiar because Hollywood has taken advantage of the beautiful settings and made them the backdrop of movies and TV shows. Get ready to visit the Wild West!

Back to Table of Contents

Introduction



The drive from Los Angeles to Mammoth Lakes is full of beauty and history.








As you drive past the towering Sierras, you will pass historic sites made famous by California bandits.



You will be following the route of gold prospectors and of Mulholland's controversial aqueduct.



The land is full of volcanoes, ancient waterfalls, earthquake faults, and vast valleys, each with a unique tale of geologic upheaval.



Many of these locations will look familiar because Hollywood has taken advantage of the beautiful settings and made them the backdrop of movies and TV shows. Get ready to visit the Wild West!

Back to Table of Contents

Tips

- Be careful with your speed when approaching the towns. The speed limit drops dramatically and you are in danger of getting a ticket if you don't comply.
- 2. Sometimes you will be driving long distances between towns, so watch your gas gauge. Most of the small towns will have gas stations, but the prices tend to be very high. The best bet is to top off your tank in Mojave.
- 3. Don't expect to have cell phone coverage on all parts of the drive. Download anything that you want to have available at all times. For example, if you use Google Maps, get the route on your phone while you are in town. It will still be on your phone when you are out of service.

- You are driving through a desert. You should always carry extra water in your car.
- 5. Mammoth Lakes is 7,800 feet high--and the top of Mammoth Mountain is over 11,000 feet. Many people experience minor effects of altitude sickness, including dizziness, nausea, fatigue, headache, and insomnia. To counteract the effect, you should eat lightly and drink plenty of liquids. Also avoid drinking alcohol during the first 24 hours of your visit.

Back to Table of Contents